


INVESTMENT SITE PASSPORT

BELAYA KALITVA DISTRICT ROSTOV REGION





Investment site passport Belaya Kalitva district, Rostov region


Name of a site	Site for construction of sugar beet processing business			
Address, location of a site (municipal unit, town, district)	Rostov region, Belaya Kalitva district, Belaya Kalitva town, Chernyshevskogo str. 8			
Actual use	Agricultural lands, industry lands			
Site plan (location within the boundaries of municipal unit)	Belaya Kalitva district			

Fragment of a general layout showing the site (in compliance with a general layout)	Investment site for construction of a sugar mill Belaya Kalitva town 2. Белая Калитва
Functional zone (in compliance with a general layout)	For agricultural industry
Territorial zone (in compliance with land use and development rules)	Agricultural lands, industry lands
Town-planning regulations (in compliance with land use and development rules)	No

PHOTOMATERIAL









Site use proposal	For sugar mill construction	
Expected provision procedure	Lease followed by the official registration of ownership	
THE MAIN INFORMATION AB	1	
Area (square kilometers or hectares)	200 ha	
Cadastral number (if available)	Cadastral quarter 61:04:0600009 61:04:0600011	
Cadastral layout plan (Information System Designed for City Planning or information from public cadastral maps)	1374 БЕЛАЯ КАЛИТВА 1374 БЕЛАЯ КАЛИТВА 1391 120 130 10104 10105 10106	
Land category	Belaya Kalitva town, Lands of the former collective farm "Voskhod"	
Type of use permitted	For farming industry	

Information on availability of possessors of right, land owners	Belaya Kalitva town
Availability of public easements (no, yes), (if yes - brief description)	No
Information on availability of possessors of right, estate property owners	There is no estate property
Land issues requiring settlement when placing the land at disposal	No
The possibility of area reformation (redistribution, allotment, parcelling)	Parcelling out of land from the land mass is possible according to the developer requirements
Nearby production facilities (industrial, agricultural, and other), distance from them (meters or kilometers)	At 700 meters' distance from the site there are industrial lands (mined-out quarry), at 1,5 kilometers' distance there is an airport, federal highway - 1 kilometer, lime factory - 3 kilometers
Distance to nearby residential buildings (meters or kilometers) Availability of fencing	No fencing
(yes, no)	The remaining

POSSIBILITY TO CONNECT THE SITE TO ENGINEERING AND TRANSPORTATION INFRASTRUCTURE

Type of infrastructure	Unit of measure	Actually available resources on the site	Technical feasibility of connection
Gas	Cubic meters per day		Gas distribution substation High-pressure gas line - 3.0 km from the elevator of the "Yug Rusi" subsidiary
Water supply	Cubic meters per year		Construction of water wells on Seversky Donets river – 1 km
Electric energy	Kilowatt		Feasibility of production facilities connection to the power supply (capacity – 1,6 megawatt) 2 km from the high-voltage line 110 kW. Connection to the elevator of the "Yug Rusi" subsidiary
Heating	Gigacalories per hour		No
Steam	Bar		No
Sewage	Cubic meters		Sewers are not available.
system	per year		Construction of local waste treatment facilities at industrial lands (mined-out quarry)

TRANSPORT INFRASTRUCTURE

Motor road	The site is located in 1 km from the federal highway M-21
Branch line	4,5 km to the shipping point of Co Ltd "UG-ZERNO PLUS", Belaya Kalitva station
Port / Dock	170 km from the port
	in Rostov-on-Don